

169ft

CANADA

timeline and considerations

6649ft

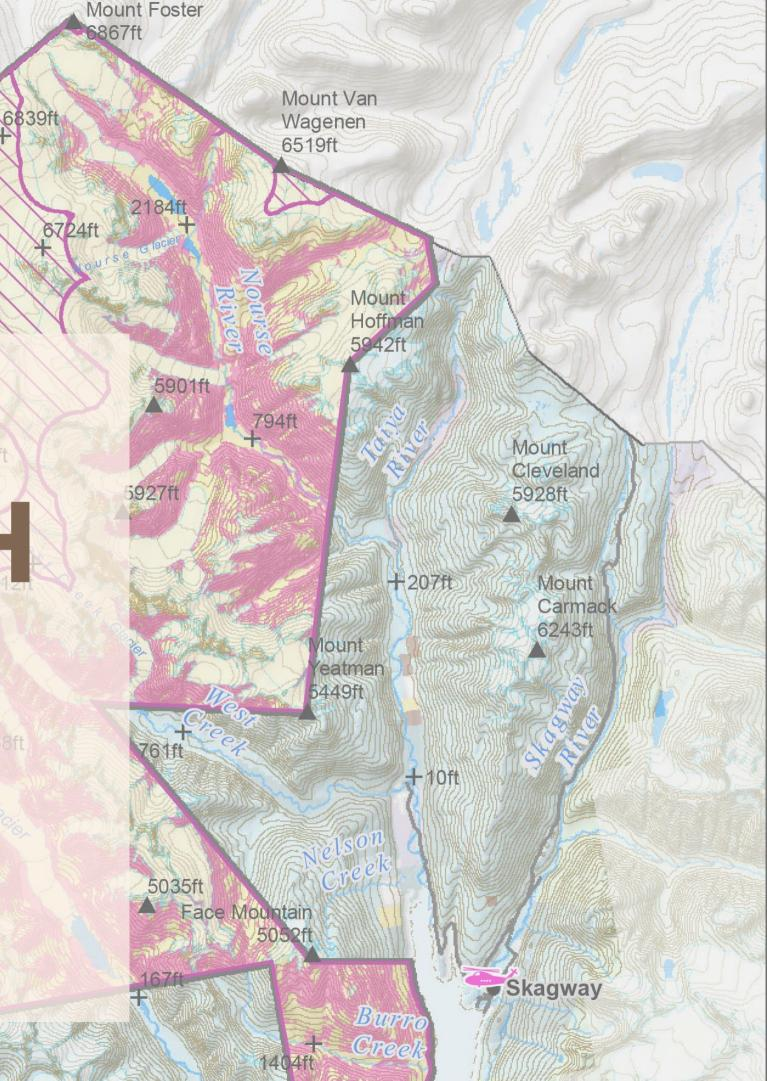
Mount Prinsep 5702ft

Four Winds

Mountain

6535ft

Tahini River



"The greatness of a nation and its moral progress can be judged by the way its animals are treated."

A DESCRIPTION OF A DESC

MAHATMA GANDHI



Why care?

about MOUNTAIN GOA and other wildlife

SUBSISTENCE FOOD / HUNTING

90% of local people utilize subsistence resources to feed their families. Mountain goats are a major target for local subsistence hunters and trophy hunters.

CULTURAL IMPORTANCE

Chilkat and Chilkoot Tlingit people have an ancient and ongoing relationship with mountain goats, whose wool is used to weave the famed Chilkat blankets.

NATURE-BASED TOURISM / ECONOMY

Visitors enjoy watching wildlife. Tourism is a major source of revenue.

BIODIVERSITY / RESILIENCE

Chilkat mountain goats are genetically unique, and that unique genetic heritage may be important for evolutionary resilience. Diverse, complex ecosystems are more resilient to stressors and changes.

STUDIES HAVE REPEATEDLY SHOWN DISTURBANCE OF DENNING BROWN BEARS AND WOLVERINES BY HELICOPTERS

RESULTING IN DEN ABANDONMENT AND REDUCED CUB SURVIVAL

1996: 3RD CLASS HAINES BOROUGH ADVISORY VOTE

Voters do not support regularly scheduled helicopter tours within the Haines Borough. (summer tours)

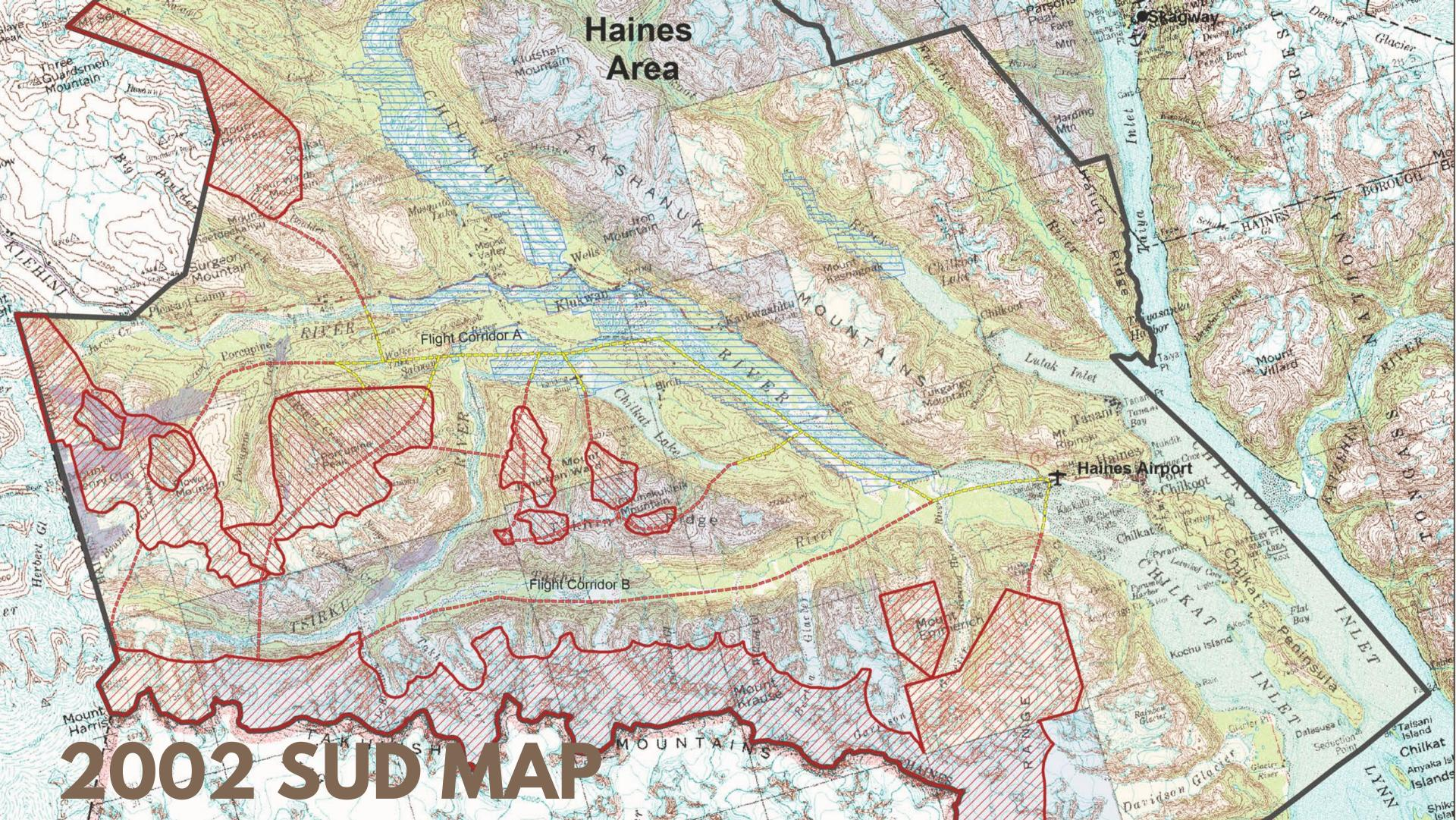
2001: 3RD CLASS HAINES BOROUGH ADVISORY VOTE

"Do you support the managed use of helicopters in the Haines Borough for commercial recreation, including heli-skiing, between the dates of February 1st and April 30th each year?"

How your vote will be interpreted: Management of State and Federal lands in the Haines Borough is at the discretion of the State of Alaska's Department of Natural Resources, the U.S. Forest Service, and Bureau of Land Management. For the purposes of this advisory vote, "managed" means that local planners would make recommendations to these regulatory agencies.

Advisory vote result: YES 55% NO 45%

Haines Heliski Management | Nov 2021



2004:

The state withdraws the SUD regulations in May 2004; the regulations were not finalized so were never enforceable.

The Northern Wild Sheep and Goat Council (NWSGC) releases a position statement on helicoptersupported recreation and mountain goats. {mtn. goats don't habituate, need 1500 m. buffers around critical habitat}

2005: HAINES BOROUGH BEGINS MANAGING COMMERCIAL HELISKIING

establishing "designated conditions" for commercial heliski tours, including a map where heliskiing may occur on state land.

2010:

ADF&G BEGINS LONG-TERM COLLARED GOAT STUDY OF LOCAL MOUNTAIN GOAT HABITAT USAGE.

collecting over 200,000 GPS locations to help determine goat movement patterns over time.

2011:

BOROUGH AMENDS THE HELISKI MAP, INCREASING HELISKI AREA

The amendment removed protections for wildlife below 1500' along the Takhinshas and elsewhere. The borough combines skier and photo days in the allotment. Total skier days available increased from 1200 to

2600.



2013:

The borough adopts "Haines Borough Administrative Policy--Heliskiing GPS Data Collection, Submission, and Compliance" which includes:

"GPS units will be part of the helicopter, operating with flight following or tracking, and be submitted directly through the helicopter operator (e.g. Temsco, Coastal Helicopter)." "The term "part of the helicopter" means: installed into the helicopter, using power from the helicopter, and managed by the pilot."

2018:

Division of Wildlife Conservation, ADF&G, Wildlife Research Report: Mountain Goat Resource Selection in the Haines-Skagway Area: Implications for Helicopter Skiing Management (culmination of long- term study from 2010-2018). "Land management decisions need to incorporate information about trade-offs associated with proposed uses in order to have socially and politically acceptable outcomes. In the case of helicopter skiing management, the economic benefits of helicopter skiing activity are commonly balanced against impacts on wildlife habitat and populations, local property values, nonmotorized backcountry activities, commercial snowmachine operations, and personal aesthetic considerations. "



GOAT WINTER HABITAT / HELISKI AREA (NORTH)

Ferebee

Chilkoot



GOAT WINTER HABITAT / HELISKI AREA (SOUTH)

Takhin

Takhinsha



5 10 Kilometers

Porcupine.



2020:

The Northern Wild Sheep and Goat Council (NWSGC) releases a revised

position statement on Commercial & Recreational Disturbance of Mountain Goats: Recommendations for Management."

Management/Monitoring:

"Development of policy that fosters data sharing between operators and local biologists to aid in development of effective mitigation strategies needed to reduce risk of potential disturbance to mountain goats (sensu Wilson et al. 2011)."

2020:

Report by Crupi, Gregovich and White, **September 23, 2020:**

"The effects of heli-skiing disturbance during early season and late season hibernation may be pronounced and have the potential to cause den abandonment."

2020:

ADF&G Advisory – Closure to mountain goat hunting between the Kicking Horse River and Davidson Glacier (RGO26). 40% fewer goats observed between September 2016 and 2019.

ADF&G Advisory – Takhinsha Range closed to mountain goat hunting between Canadian border and Garrison Glacier (RGO26). 54% fewer goats observed between Sept. of 2016 and 2019.

2021:

Due to the ongoing low numbers and continued vulnerability of goats in both areas, the above ADF&G emergency goat hunting closures were **reissued** for the 2nd year in a row.

Haines Heliski Management | Nov 2021

40%

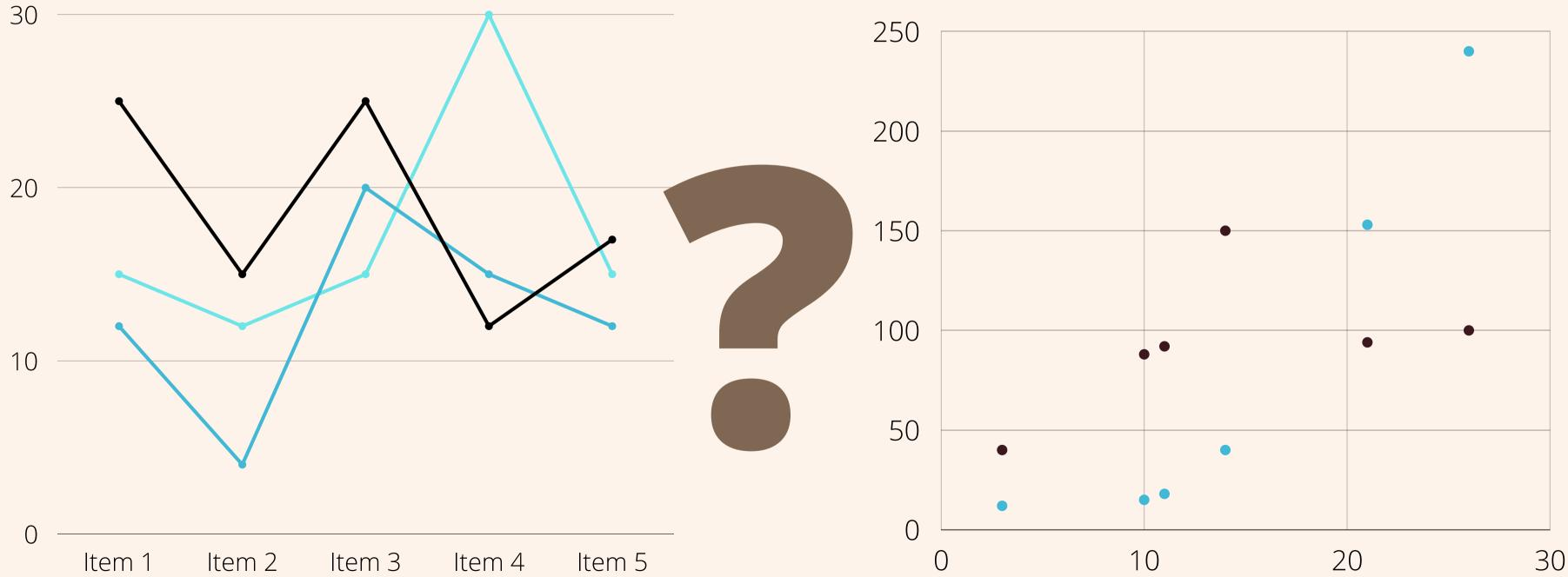
FEWER GOATS OBSERVED BETWEEN THE KICKING HORSE RIVER AND DAVIDSON GLACIER (SEPT 2016-2019). FEWER GOATS OBSERVED BETWEEN CANADIAN BORDER AND GARRISON GLACIER (SEPT 2016-2019).

54%

"THE EFFECTS OF HELI-SKIING DISTURBANCE DURING EARLY SEASON AND LATE SEASON HIBERNATION MAY BE PRONOUNCED AND HAVE THE POTENTIAL TO CAUSE DEN ABANDONMENT, RESULTING IN ENERGETIC COSTS WHICH MAY LEAD TO WEIGHT LOSS AND DECREASED CUB SURVIVAL" [18, 21, 27]. -CRUPI, GREGOVICH AND WHITE, SEPT.23, 2020

"REYNOLDS ET AL. [27] DOCUMENTED FIVE CASES WHERE HELICOPTER ACTIVITY IN THE EARLY DENNING SEASON CAUSED DEN ABANDONMENT, AND SWENSON ET AL. [18] FOUND THAT DENS ABANDONED IN THE EARLY WINTER LED TO CUB MORTALITY AND TRAVEL UP TO 30 KM TO **ESTABLISH A NEW DEN SITE."** -CRUPI, GREGOVICH AND WHITE, SEPT.23, 2020

HAINES IS THE ONLY ENTITY MANAGING HELISKING WITHOUT A STAFF BIOLOGIST--ADF&G GUIDANCE IS ESSENTIAL



GPS DATA COLLECTION NOT CURRENTLY ENFORCEABLE

CODE

5.24.040 GENERAL PERMIT CONDITIONS AND REGULATIONS.

D. Every permit holder shall use global positioning system ("GPS") equipment capable of tracking and preserving information establishing the route taken by the helicopter to and from the skiing and snowboarding area and all landings. This information shall be cataloged in a manner requested by the borough and provided when requested by the borough during each commercial ski tour season. Borough requests for this information are limited to enforcement of boroughpermitted activity.



POLICY SINCE 2013, BOROUGH POLICY STATES:

"GPS units will be part of the helicopter, operating with flight following or tracking, and be submitted directly through the helicopter operator (e.g. Temsco, Coastal Helicopter)." "The term "part of the helicopter" means: installed into the helicopter, using power from the helicopter, and managed by the pilot."

WITHOUT COMPREHENSIVE GPS DATA SHARING,

MANAGERS LACK THE INFORMATION TO PROTECT WILDLIFE--OR TO ASSESS WHETHER HELITOURISM IS IMPLICATED IN DECLINES "IF ALL THE BEASTS WERE GONE, THE PEOPLE WOULD DIE FROM GREAT LONELINESS OF SPIRIT, FOR WHATEVER HAPPENS TO THE BEASTS ALSO HAPPENS TO THE PEOPLE."

- CHIEF SEATTLE OF THE SUQUAMISH AND DUWAMISH

Haines Heliski Management | Nov 2021